UNHCR Hpa-An

Background information

Since June 2013, UNHCR has been piloting a system to assess spontaneous returns in the Southeast of Myanmar, a process that may start in the absence of an organized Voluntary Repatriation operation. A verified return village, therefore, is a village where UNHCR field staff have confirmed there are refugees and/or IDPs who have returned since January 2012 with the intention of remaining permanently. During the assessments, communities are also asked whether their village is a refugee village of origin, by definition a village that is home to people residing in a refugee camp in Thailand. A village where UNHCR completes an assessment can be both a verified return village and a refugee village of origin, as the two are not mutually exclusive.

Using a "do no harm" approach based around community level discussion, the return assessment collect information about the patterns and needs of returnees in the Southeast. The project does not, however, attempt to represent the total number of returnees in a state, or the region as a whole. The returnee monitoring project has been underway in Kayah State, Mon State and Tanintharyi Region since June 2013, and expanded to Kayin State in December 2013.

Total Assessments	349
Verified Return Villages	114
Refugee Villages of Origin	212

The UN Refugee

30 Sep 2015

(Â Verified Return Villages by State/Region Kayah 109 Mon 21 102 Kayah Kayah 36 36 52 **MYANMAR** Kayin 22 **Return Village** 86 Tanintharyi 35 Assessments Verified Return Villages Kayin 22 eturn Villages í (ní) Kayin No. of Returnees in assessed villages by State/Region $\langle \hat{\mathbf{m}} \rangle$ **IDP** Returnee Refugee Returnee ANGON MAWLAMYINE State THAILAND Mon ΗH Individuals ΗН Individuals 188 1055 21 69 Kayah 280 1509 88 177 Kayin 137 750 104 460 Tanintharyi 579 3298 167 630 Mon Grand Total 1184 6612 380 1336 21 **Return Villages** No. of Verified Return Villages by Type Both IDP & Refugee Refugee State IDP Returnee Returnee Returnee Taninthary 5 12 4 9 Kayah 5 22 Tanintharvi Kayin 2 16 4 Tanintharyi 9 24 2 35 28 67 19 Grand Total **Return Villages** Legend Refugee Camp Verified Return Villages by Type UNHCR Field Unit $(\hat{\mathbf{m}})$ UNHCR Field Office 24.6% 58.8% 16.7% $\langle \hat{\mathbf{n}} \rangle$ **UNHCR** Country Office Refugee Returnee

The boundaries and names used on this map do not imply endorsement or acceptance by the United Natio

Mon

Mon

Both IDP & Refugee Returnee

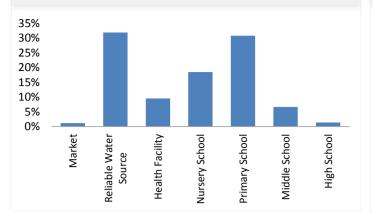
For more information, contact

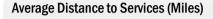
KEOGH@unhcr.org

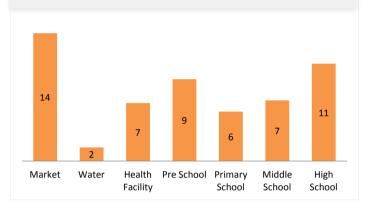
Verified Return Villages

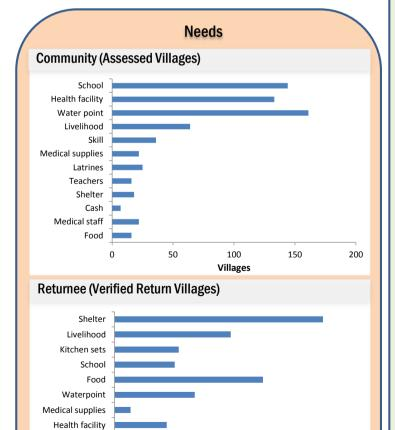
Services



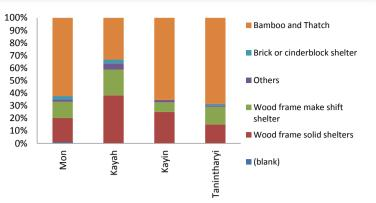




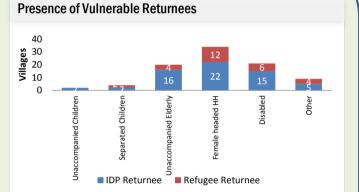




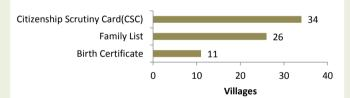
% of Shelter Types available in Assessed Villages



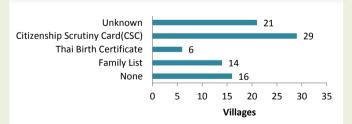
Overview in Verified Return Villages



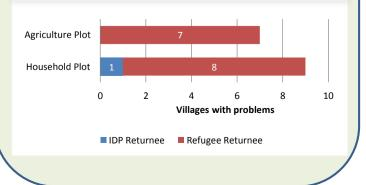
Identity Documents held by IDP Returnee



Identity Documents held by Refugee Returnee



Problems in re-occupying Land & Property



Farming tools

0

10

20

Villages

30

40

50

60